

A BRIGHT NEW DAWN Presentation August 2019

IMPORTANT NOTICE



No reliance:

This presentation is a document that has been prepared by Ora Banda Mining Limited ("Company", "OBM" or "Ora Banda") for the purpose of providing a company and technical overview of the Company. None of the Company, nor any of its related bodies corporate, their respective directors, partners, employees or advisers or any other person ("Relevant Parties") makes any representations or warranty to, or takes responsibility for, the accuracy, reliability or completeness of the information contained in this document, to the recipient of this document ("Recipient"), and nothing contained in it is, or may be relied upon as, a promise or representation, whether as to the past or future. Recipients of the document must make their own independent investigations, consideration and evaluation. By accepting this document, the Recipient agrees that if it proceeds further with its investigations, consideration or evaluation of investing in the Company, it will make and rely solely upon its own investigations and inquiries, and not upon this document.

Limited disclosure:

The information in this presentation does not purport to be complete, nor does it contain all the information that would be required in a disclosure statement or prospectus prepared in accordance with the Corporations Act 2001 (Cth). It should be read in conjunction with the Company's other periodic and continuous disclosure announcements lodged with the Australian Securities Exchange, which are available at www.asx.com.au.

Seek your own advice:

This presentation is not a recommendation to acquire Company shares and has been prepared without taking into account the individual objectives, financial situation or needs of interested individuals. Before making an investment decision prospective investors should consider the appropriateness of the information having regard to their own objectives, financial situation and needs and seek appropriate financial, legal, taxation and other appropriate advice. Except to the extent prohibited by law, the Relevant Parties disclaim all liability that may otherwise arise due to any of this information being inaccurate or incomplete. By obtaining this document, the Recipient releases the Relevant Parties from liability to the Recipient for any loss or damage that it may suffer or incur arising directly or indirectly out of or in connection with any use of or reliance on any of this information, whether such liability arises in contract, tort (including negligence) or otherwise.

No offer to acquire Company shares:

This presentation is not, and should not be considered, an invitation to acquire Company shares or any other financial products, and neither this document nor any of its contents will form the basis of any contract or commitment. In particular, this document does not constitute any part of any offer to sell, or the solicitation of an offer to buy, any securities in the United States or to, or for the account or benefit of any 'US person' as defined in Regulation S under the U.S. Securities Act of 1993 ("Securities Act of 1993 ("Securities laws of any state or other jurisdiction of the United States, and may not be offered or sold in the United States or to any US person without being so registered or pursuant to an exemption from registration.

Forward-looking statements:

The Company has prepared this presentation based on information available to it. No representation or warranty, express or implied, is made as to the fairness, accuracy, completeness or correctness of the information, opinions and conclusions contained in this announcement. To the maximum extent permitted by law, none of the Company, its directors, employees or agents, advisers, nor any other person accepts any liability, including, without limitation, any liability arising from fault or negligence on the part of any of them or any other person, for any loss arising from the use of this announcement or its contents or otherwise arising in connection with it. This presentation is not an offer, invitation, solicitation or other recommendation with respect to the subscription for, purchase or sale of any security, and neither this presentation nor anything in it shall form the basis of any contract or commitment whatsoever. This presentation may contain forward looking statements that are subject to risk factors associated with gold exploration, mining and production businesses. It is believed that the expectations reflected in these statements are reasonable but they may be affected by a variety of variables and changes in underlying assumptions which could cause actual results or trends to differ materially, including but not limited to price fluctuations, actual demand, currency fluctuations, drilling and production results, reserve estimations, loss of market, industry competition, environmental risks, physical risks, legislative, fiscal and regulatory changes, economic and financial market conditions in various countries and regions, political risks, project delay or advancement, approvals and cost estimates.

Competent Person Statements

The information in this Presentation that relates to Exploration Results, and the Sand King, Missouri Mineral Resources is based on information compiled under the supervision of Mr Andrew Czerw, an employee of Ora Banda Mining Limited, who is Member of the Australian Institute of Mining and Metallurgy. Mr Czerw has sufficient experience which is relevant to the style of mineralisation and type of deposit under consideration and to the activity which he is undertaking to qualify as a Competent Person as defined in the 2012 Edition of the 'Australasian Code for Reporting of Exploration Results, Mineral Resources and Ore Reserves'. Mr Czerw consents to the inclusion in the report of the matters based on his information in the form and context in which it appears.

The information in this Presentation that relates to Mineral Resources (with the exception of the Sand King and Missouri Mineral Resources) is based on information compiled under the supervision of Mr Andrew Czerw, an employee of Ora Banda Mining Limited, who is Member of the Australian Institute of Mining and Metallurgy. Mr Czerw has sufficient experience which is relevant to the style of mineralisation and type of deposit under consideration and to the activity which he is undertaking to qualify as a Competent Person as defined in the 2004 and 2012 Edition of the 'Australasian Code for Reporting of Exploration Results, Mineral Resources and Ore Reserves'. The Company confirms that it is not aware of any new information or data that materially affects the information included in the original market announcement. The Company confirms that the form and context in which the Competent Person's findings are presented have not been modified from the original announcement and, in the case of estimates of Mineral Resources, all material assumptions and technical parameters underpinning the estimates in the initial announcement continue to apply and have not materially changed. This information was prepared and first disclosed under the JORC Code 2004. It has not been updated since to comply with the JORC Code 2012 on the basis that the information has not materially changed since it was last reported.

The information in this Presentation that relates to Ore Reserves is based on information compiled under the supervision of Mr Craig Mann, who is an independent mining engineering consultant and a full-time employee of Entech Pty Ltd. Mr Mann has sufficient experience which is relevant to the style of mineralisation and type of deposit under consideration and to the activity which he is undertaking to qualify as a Competent Person as defined in the 2012 Edition of the 'Australasian Code for Reporting of Exploration Results, Mineral Resources and Ore Reserves'. Mr Mann consents to the inclusion in the report of the matters based on his information in the form and context in which it appears.

Unless otherwise stated, all Mineral Resources and Ore Reserves (with the exception of Missouri and Sand King) are reported in accordance with JORC 2004. The relevant information has not been updated since to comply with the JORC Code 2012 on the basis that the information has not materially changed since it was last reported.

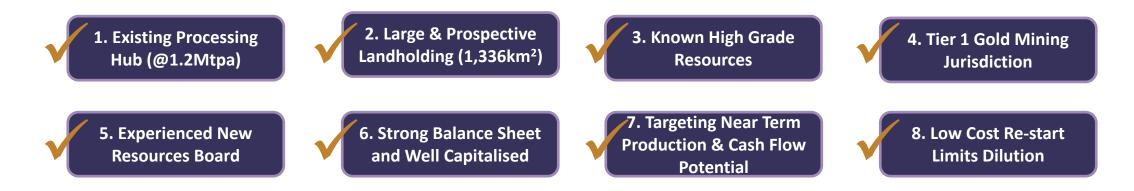
HIGH-IMPACT EXPLORATION & MINE PLANNING



• Ora Banda's focus is to unlock significant value from the Company's strategic and prospective landholding, through the following:

Exploration & Resource Definition	Systematic exploration program including infill and extensional drilling of high priority resources together with a regional exploration program testing a number of advanced prospects
Detailed Mine Planning	12 month evaluation period for Reserve estimation, mine planning, approvals, study work and the economic modelling required prior to production restart

- Targeting a robust Definitive Feasibility Study ("DFS") (completion expected in 2H 2020) to underpin future project development
- It will be the first opportunity to properly optimise the ore delivery schedule and maximise cash flow, ensuring a strong, de-risked business, underpinned by the following key characteristics:

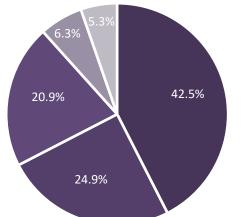


CORPORATE OVERVIEW



Ora Banda Mining (ASX:OBM)		
Share Price (9 August 2019)	A\$/sh	0.235
Shares on issue	Μ	486.4
Options on Issue	Μ	33.2
Market Capitalisation	A\$m	114.3
Cash (31 July 2019) ¹	A\$m	13.5
Enterprise Value	A\$m	100.8

Ora Banda Mining (ASX:OBM)



Hawkes Point
Other Shareholders
Institutional Shareholders
GR Engineering
Pit n Portal

Board of Directors	
Peter Mansell Non-executive Chairman	 Corporate lawyer with over 40 years' experience Currently Non-executive Chairman of Energy Resources of Australia Limited (subsidiary of Rio Tinto)
David Quinlivan Managing Director	 Mining Engineer with significant mining and executive leadership experience Currently Non-executive Chairman of Silver Lake Resources Limited
Keith Jones Non-executive Director	 Chartered Accountant with 38 years of industry experience including acting as Chairman of Deloitte Australia Chairman of Cannings Purple
Mark Wheatley Non-executive Director	 Chemical engineer and former investment banker with +30 years in the mining and related industries Non-executive Director of Peninsula Energy Ltd
Management	
Tony Brazier Chief Financial Officer	• Chartered accountant and senior finance professional with over 20 years' experience across a range of industries including mining & metals, oil & gas, infrastructure and manufacturing
Andrew Czerw GM Resource Development	Highly experienced geoscience professional with over 25 years of significant senior management experience in Australia and overseas

1. At 31 July 2019 the company had working capital of -\$0.8 million, comprising of \$0.6 million in trade & other receivables less \$1.4 million in trade & other payables



EXCELLENT FOUNDATION FOR PRODUCTION

ONLY \$8.5M OF PLANT CAPEX REQUIRED



- Significant 1.2Mtpa Davyhurst Processing Plant in place
- GRES has estimated the capital cost to complete remedial works and recommission this processing plant on an EPCM basis to be \$8.5m
- Represents a 43% reduction in the Company's previous capital cost estimate and includes contingency of \$0.84m
- GRES estimated time to complete remedial works program and recommission the plant to be only 24 weeks from commencement
- Configuration enables treatment of both oxide and fresh ores



EXISTING INFRASTRUCTURE IN PLACE



- Significant infrastructure in place facilitates near term production with low capex
- Not shown here:
 - Admin buildings
 - Workshops
 - Airstrip
 - Large bore field

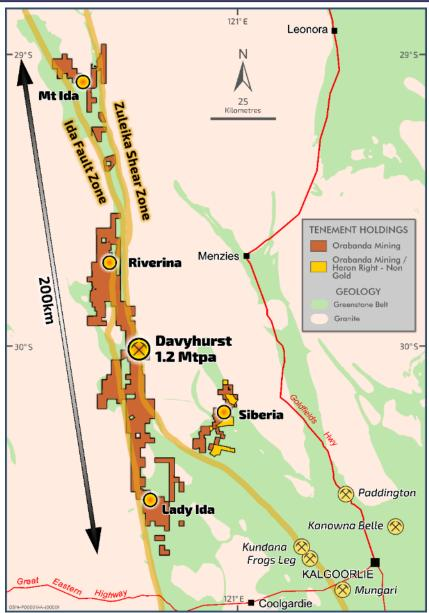




LARGE & PROSPECTIVE TENURE



- Large scale project, covering 200 strike kilometres of highly prospective greenstone belt
- Project located 120km NW of Kalgoorlie
- Landholding of 1,336km², comprising 112 tenements
 - Strong project pipeline from grass roots through to near mine
- Strategic tenement consolidation occurred in 2007
 - No coherent exploration undertaken since then
- Tenements host two very significant geological structures
 - Zuleika Shear (associated with Kundana & Frogs Legs)
 - Ida Fault



HIGH GRADE RESERVE & RESOURCE



- 23 individual deposits in Resources, and only two of these deposits in Reserve
- Potential to increase Resources and Reserves with infill and extension drilling
- Mineral Resource: 21.0Mt @ 2.6g/t for 1.8Moz
- Company focused on building Resources and converting Resources to Reserves
- Five key projects contain a high-grade
 Resource of 9.2Mt @ 2.8g/t for 840koz
 - Mine Reserve: 2.0Mt @ 2.3g/t for 150koz

	MINERAL RESOURCE TABLE*													
PROJECT	MEAS	URED	INDIC	ATED	INFE	RRED	TOTAL MATERIAL							
	('000t)	(g/t Au)	('000t)	(g/t Au)	('000t)	(g/t Au)	('000t)	(g/t Au)	('000oz.)					
DAVYHURST TOTAL	138	3.5	12,441	2.5	8,187	2.4	20,728	2.4	1,640					
MOUNT IDA TOTAL	-	-	136	18.6	182	10.2	318	13.8	141					
COMBINED TOTAL	138	3.5	12,577	2.7	8,369	2.6	21,046	2.6	1,780					

ORE RESERVE TABLE**												
PROJECT PROBABLE TOTAL MATERIAL												
	('000t)	(g/t Au)	('000t)	(g/t Au)	('000oz.)							
MISSOURI	1,205	2.2	1,205	2.2	85							
SAND KING	820	2.5	820	2.5	65							
COMBINED TOTAL	2,025	2.3	2,025	2.3	150							

* Refer to ASX announcement dated 15 December 2016 & 3 January 2017 and to ASX release "Prospectus" dated 30/4/2019, for classified Mineral Resources reported in accordance with the JORC Code. Note: The above table contains rounding adjustments

** Refer to ASX announcement dated 15 December 2016 & 14 February 2017). The above table contains rounding adjustments

9

23 &

Two

1.8Moz

2.8 g/t



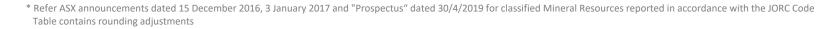
MINE DEVELOPMENT PROGRAM

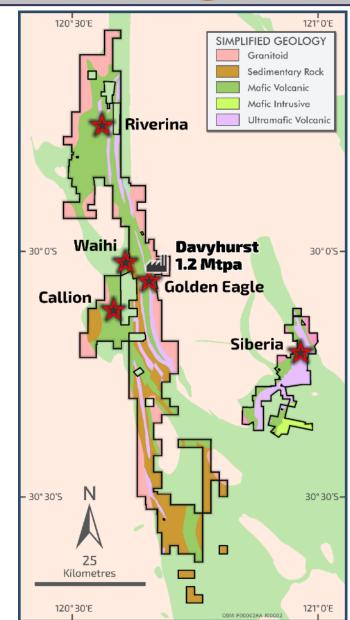
KEY DEPOSIT SUMMARY



Deposit	Target	Distance to Plant	Current JORC Resource*
Riverina	OP	48km	2.6Mt @ 2.5g/t for 205koz
Waihi	OP & UG	3km	914Kt @ 2.4g/t for 71koz
Callion	OP & UG	14km	169Kt @ 2.6g/t for 14koz
Siberia	OP	37km	4.8Mt @ 3.2g/t for 498koz
Golden Eagle	UG	2km	656Kt @ 2.5g/t for 54koz
TOTAL			9.2Mt @ 2.8g/t for 840koz

- Focused on five advanced deposits, all well-understood and close to the plant:
 - Currently contains 9.2Mt @ 2.8g/t for 840koz*
- **Objective:** Resource Upgrade & Extension leading to Reserve Definition
- Targets: both open pit & underground
- Deliverables:
 - Expanded JORC 2012 Resource upgrades \rightarrow JORC 2012 Reserves
 - Reserves to be incorporated into DFS
 - DFS expected to deliver key parameters of initial 5-year mining investment case







Dverview

Resources

Potential

υ

Programm

Planned

Existing

Exploration

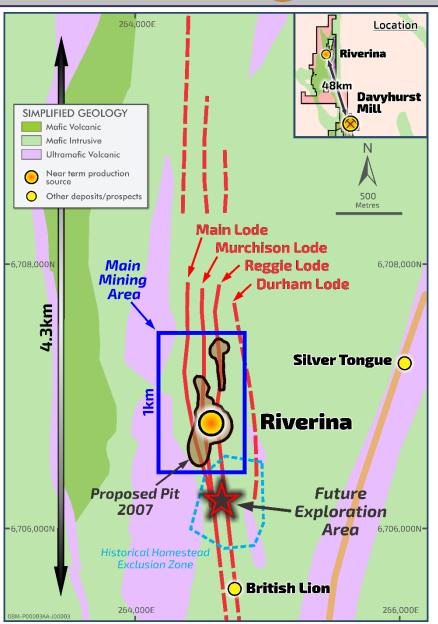
RIVERINA



Priority development target with significant open pit and underground potential. Near term low strip open pit production opportunity, and only 48km by road from Davyhurst plant

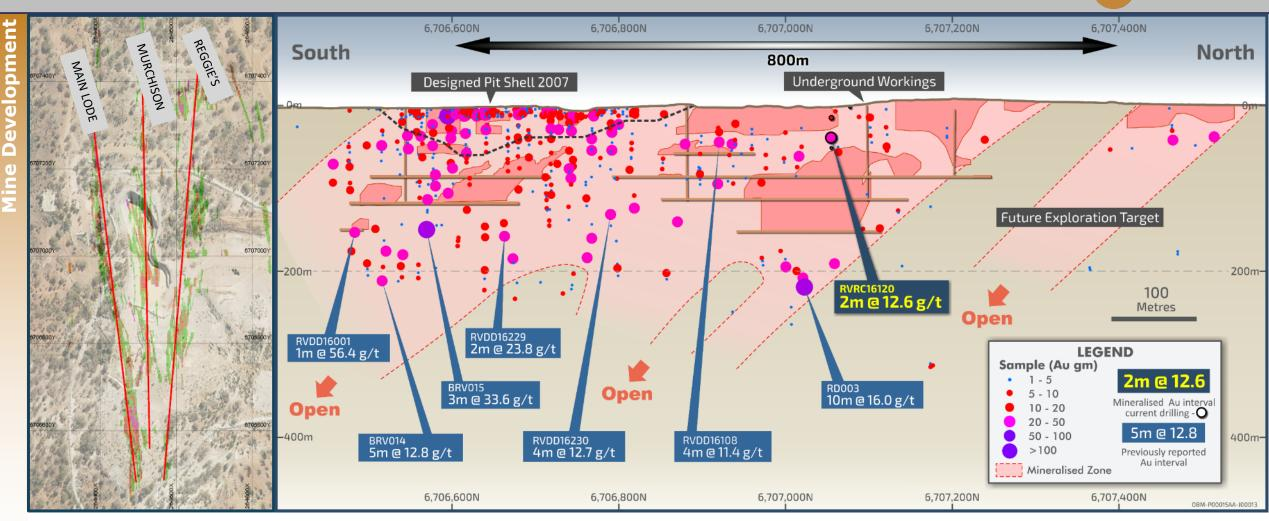
- Riverina deposits host three significant lodes
 - Main Lode, Murchison Lode & Reggie Lode
- Existing Resource of 2.6Mt @ 2.5g/t for 205koz*
 - Along strike & depth extensions exist, poorly tested to date
 - Considerable scope to grow resource base
- Development effort focussed on JORC 2012 Resource upgrades & Reserve definition
- Planned drilling program of +13,800m
- Focus defined on "*Main Mining Area*" and underground potential remains open

* Refer ASX announcements dated 15 December 2016, 3 January 2017 and 'Prospectus' dated 30/4/2019 for classified Mineral Resources reported in accordance with the JORC Code



RIVERINA (MAIN LODE)

13



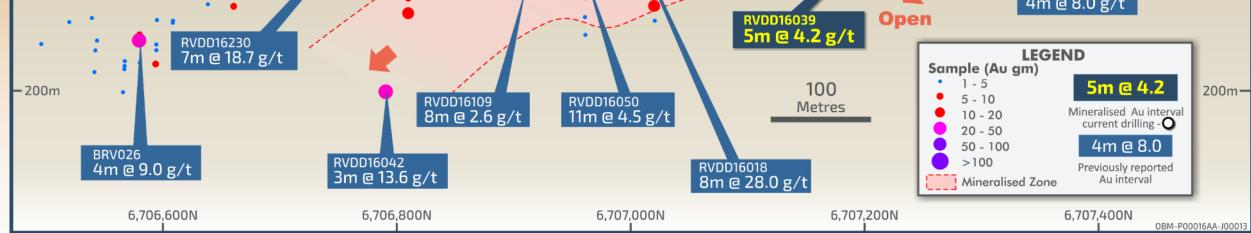
ORABANDA

- Resource Definition Drilling well under way aimed at delivering Open Pit Mine Reserves
- Primary focus is on resource upgrades & expanding open pit reserve

* Refer ASX announcements dated 17 April 2018 and 29 July 2019. For further drilling details refer the 'Project Overview' page of the OBM website (www.orabandamining.com.au)

ORABANDA **RIVERINA MURCHISON LODE** MINING elopment 6,706,600N 6,706,800N 6,707,200N 6,707,000N 6,707,400N South North 800m Designed Pit Shell 2007 P - 0m 6 RMRC155 12m @ 2.2 g/t Open 100m 100m -^{RV020} 4m@8.0g/t

0m-



Development focus on northern end of Murchison Lode for possible pit extensions

RIVERINA REGGIE LODE

15

<u>evelopment</u> 6,706,600N 6,706,800N 6,707,000N 6,707,200N 6,707,400N South North 800m Designed Pit Shell 2007 Designed Pit Shell 2007 **-** 0m Ωm. **RV124** RVDD16229 2m@28.7g/t 2m@17.2g/t 100m--100m RV116 11m @ 4.6 g/t Open Open LEGEND Sample (Au gm) -200m 200m-RVRC16114 15m @ 2.8 g/t RMRC006 **RVRC16114** 1 - 5 8m @ 2.0 9m@4.0g/t 8m@2.0g/t 5 - 10 Mineralised Au interval 10 - 20 current drilling - O 20 - 50 100 RV029 7m @ 7.9 g/t 50 - 100 12m @ 27.7 RMRC051 RVRC16095 Metres 12m@27.7g/t 12m@4.9g/t >100 Previously reported Au interval Mineralised Zone 6,706,600N 6,706,800N 6,707,000N 6,707,200N 6,707,400N OBM-P00017AA-J00013

ORABANDA

MINING

Reggie Lode displaying shallow near surface oxide mineralisation



Dverview

Existing

Exploration

M

Potential

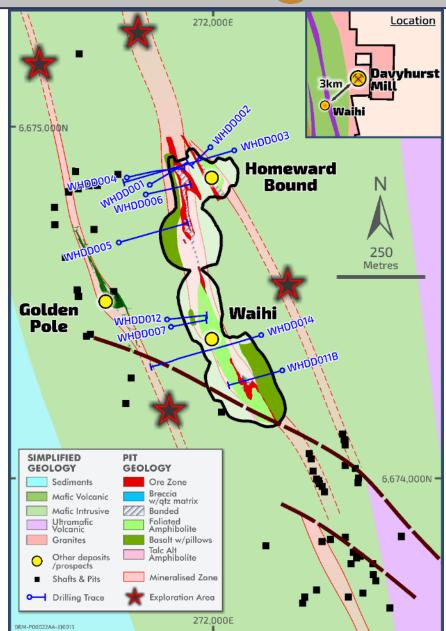


16

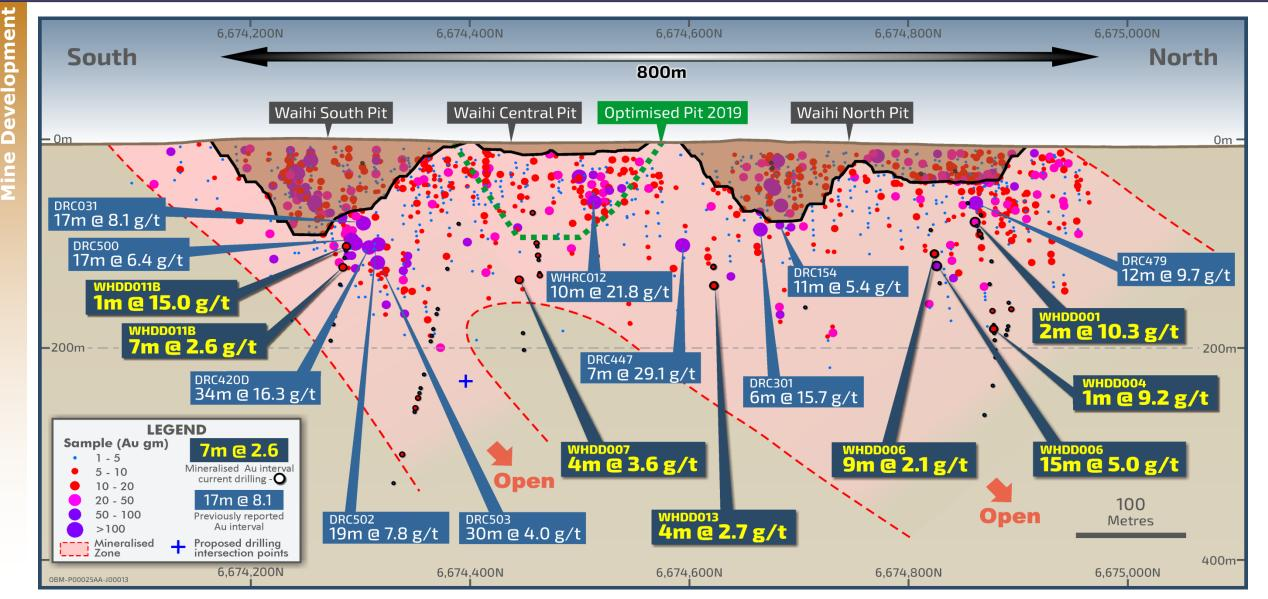
Priority exploration target with both open pit and high grade underground potential. Near term production opportunity. Only *3km from Davyhurst plant*

- Waihi deposits host three significant lodes esources
 - Waihi Main, Homeward Bound & Golden Pole •
 - Existing Resource of 914Kt @ 2.4g/t for 71koz* •
 - Considerable scope to grow resource base.
 - Extensional drilled commenced •
 - The Golden Pole mine to be drill tested early
- Ð rogramm Planned
- Exploration effort focussed on JORC 2012 Resource upgrades & Reserve definition
- Focus on extending high grade underground targets

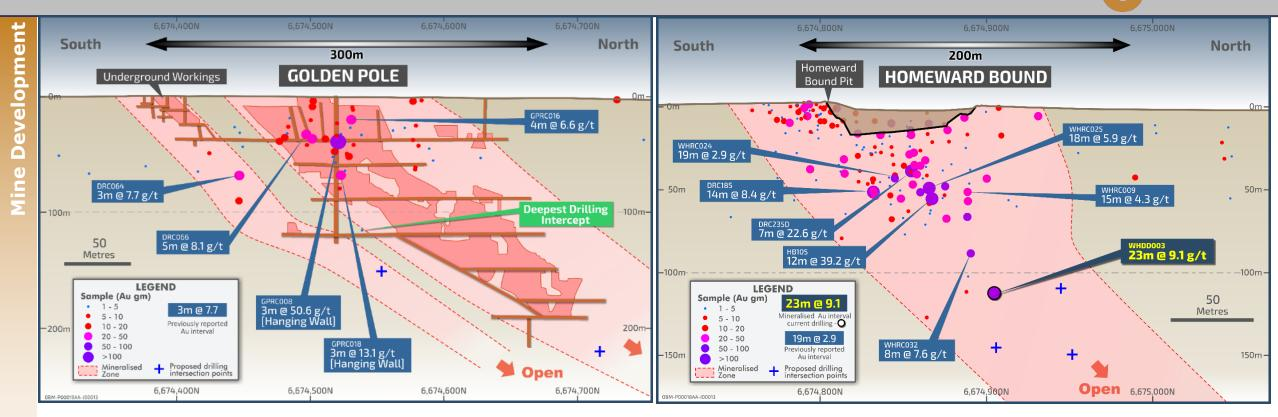
* Refer ASX announcements dated 15 December 2016, 3 January 2017 and 'Prospectus' dated 30/4/2019 for classified Mineral Resources reported in accordance with the JORC Code







WAIHI (HOMEWARD BOUND & GOLDEN POLE)



ORABANDA

- Golden Pole produced 81kt @29.6g/t for 77koz** (between 1900 and 1939)
- Golden Pole historically mined to a depth of <u>190m</u> below surface (275mRL)
- Latest drill result on Homeward Bound, 23m at 9.1g/t yet to be followed up, drilling planned
- Diamond drilling commenced and continuing on Golden Pole, Homeward bound and Waihi

* Refer ASX announcements dated 17 April 2018 and 29 July 2019. For further drilling details refer the 'Project Overview' page of the OBM website (www.orabandamining.com.au)

18 ** Historical underground production figures sourced from WA Mines Department Records (Minedex).

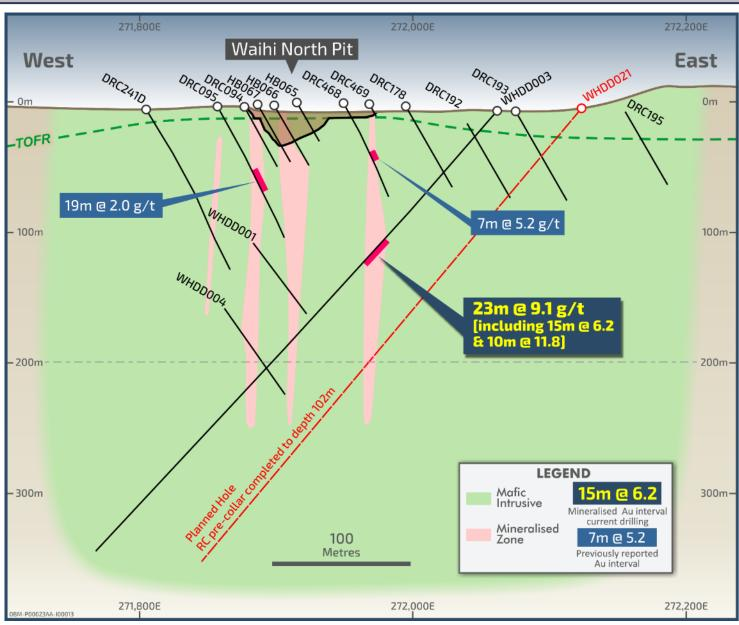
2 WAIHI - HOMEWARD BOUND CROSS SECTION



line Development

19

- Hole WHDD003 drilled in 2018 returned 23m @ 9.1g/t
- The intersection is open down plunge and along strike to the north
- Follow up drilling planned
- Hole WHDD021 pre-collar now drilled, diamond tail to follow



* Refer ASX announcements dated 17 April 2018 and 29 July 2019. For further drilling details refer the 'Project Overview' page of the OBM website (<u>www.orabandamining.com.au)</u>





Dverview

Existing

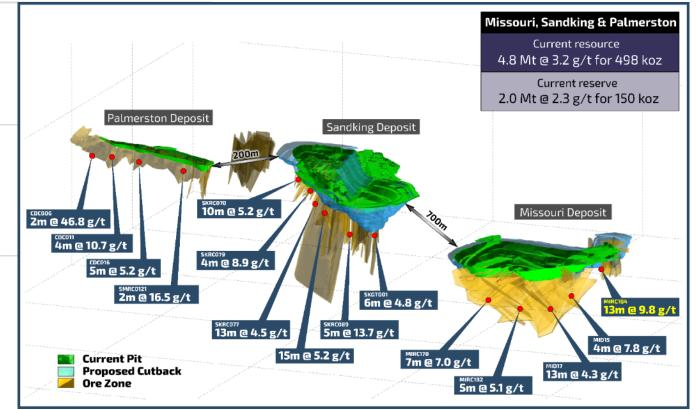
Exploration

Programme

Planned

Sand King and Missouri present open pit cut-back mining opportunities located only 37km from Davyhurst Plant. Revised mine evaluation works targeting higher margin / higher grade ore tonnes

- Resource of 4.8Mt @ 3.2g/t for 498koz* Resource
 - Series of parallel, north east trending sub vertical shear lodes of sulphide alteration
- Potential Strong underground potential remains
 - Pearling Grounds (between Sand King & Missouri)
 - Opportunity to re-optimise ore reserve to integrate into overarching project outcomes
 - Mine evaluation studies expected to deliver revised Ore Reserve statement without further drilling



* Refer ASX announcements dated 15 December 2016, 3 January 2017 and 'Prospectus' dated 30/4/2019 for classified Mineral Resources reported in accordance with the JORC Code

** Refer ASX Reserve announcements dated 15 December 2016 and 14 February 2017

*** Refer ASX announcement dated 22 February 2017. For further drilling details refer the 'Project Overview' page of the OBM website (www.orabandamining.com.au)

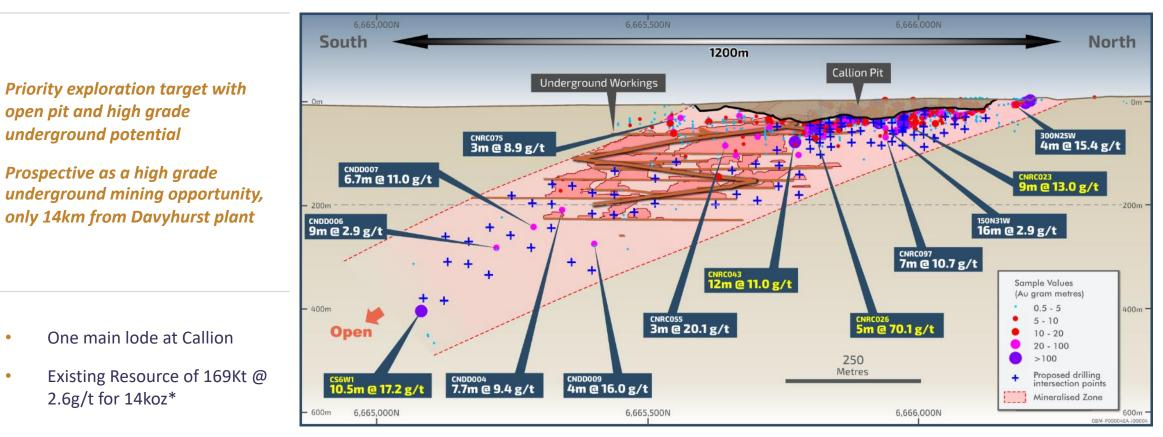




Resources

Existing

Exploration



Programme

Planned

- Depth extensions will be targeted down-dip & down-plunge Potential
 - Surface expressions on the main Callion vein traced in outcrop over 1.2km strike length

- JORC 2012 Resource upgrades & Reserve definition (OP & UG)
 - Planned drilling of 4,300m .
 - Focus extending high grade underground targets .

* Refer ASX announcements dated 15 December 2016, 3 January 2017 and 'Prospectus' dated 30/4/2019 for classified Mineral Resources reported in accordance with the JORC Code

** Refer ASX announcement dated 31 August 2017. For further drilling details refer the 'Project Overview' page of the OBM website (www.orabandamining.com.au)

GOLDEN EAGLE



Mine Development xisting

Exploration

Potentia

rogramme

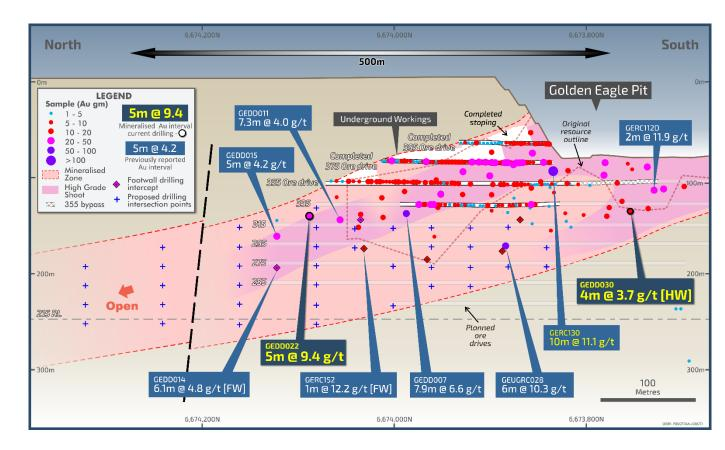
۵.

Planned

Dverview

Advanced development opportunity ~2 km from Davyhurst Plant. Underground mine developed to 150m vertical depth. Significant potential for extensions to the Resource at depth

- The North & Central Shoot have an existing Resource of 656Kt @ 2.5g/t for 54koz*
 - High grade underground mine potential
 - Deepest hole Central Shoot shows grade with 6.0m @ 10.3g/t
 - Latest North Lode result 5m @ 9.4g/t
 - Complete JORC 2012 Resource Upgrade → Maiden Underground Reserve



* Refer ASX announcements dated 15 December 2016, 3 January 2017 and 'Prospectus' dated 30/4/2019 for classified Mineral Resources reported in accordance with the JORC Code

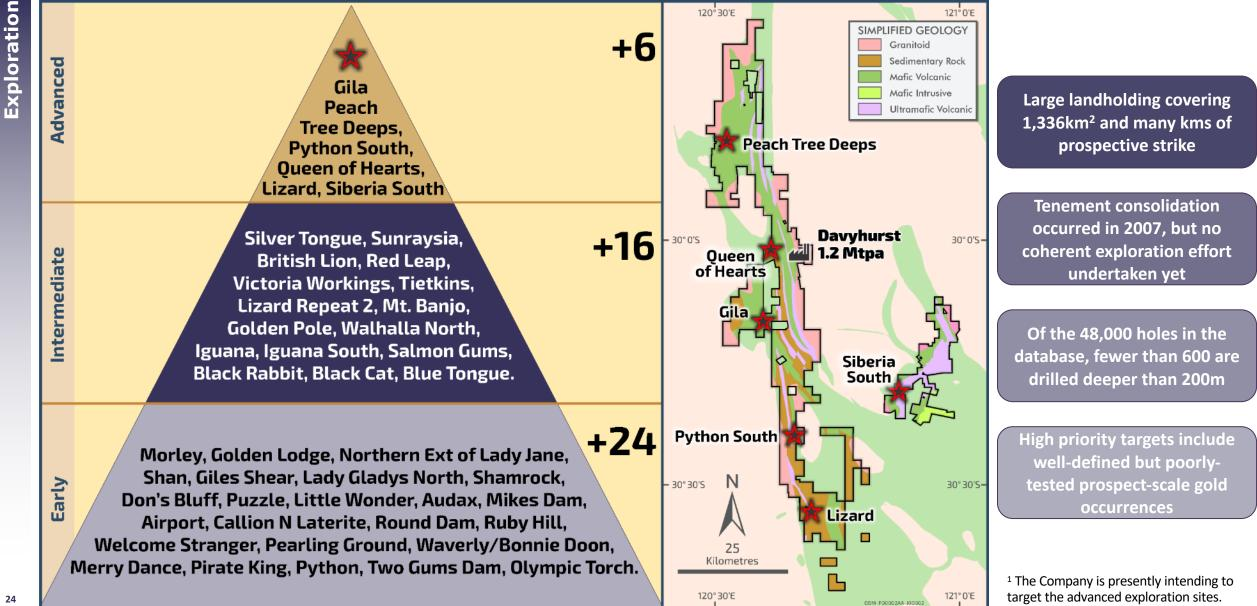
** Refer ASX announcements dated 17 April 2018 and 29 July 2019. For further drilling details refer the 'Project Overview' page of the OBM website (www.orabandamining.com.au)



EXPLORATION PIPELINE

VERY PROSPECTIVE EXPLORATION



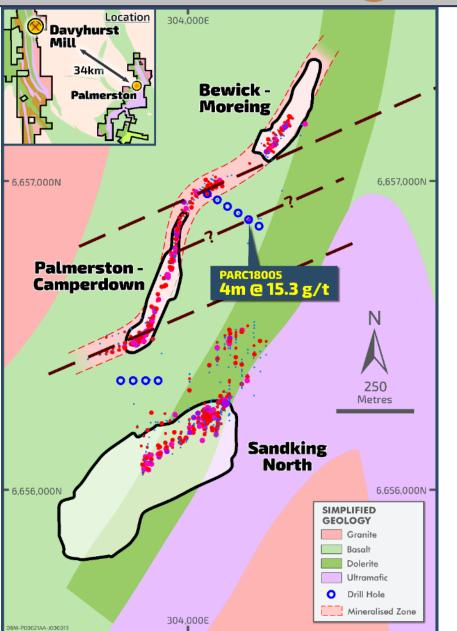


EXPLORATION - SIBERIA



25

- Exploration scout drilling (2018) east of Bewick Moreing and North of Sandking intersected a new mineralised surface
- PARC18005 returned 4.0m @ 15.3g/t from only 13 metres, including 2.0m @ 29.8g/t
- Structure remains largely untested, and the Company is planning additional drilling to further evaluate the high-grade potential of this mineralised structure.

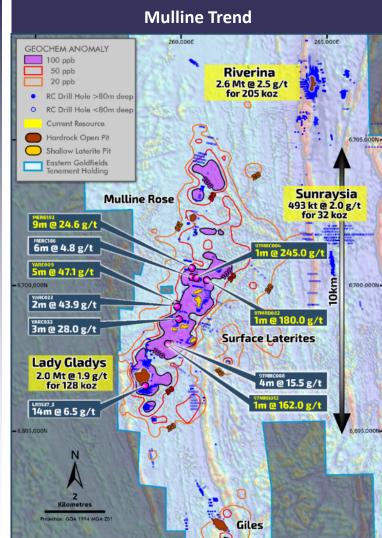


* Refer ASX announcements dated 17 April 2018 and 29 July 2019. For further drilling details refer the 'Project Overview' page of the OBM website (www.orabandamining.com.au)

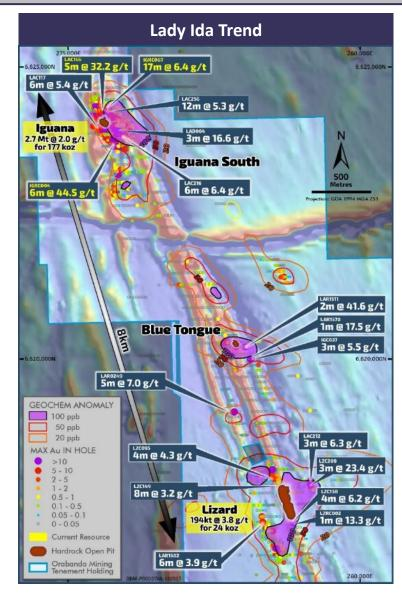
HIGH ORDER PROSPECTS TO BE TESTED







- Prospective for numerous open targets
- Well defined but poorly tested advanced prospect scale gold mineralisation
- 10 km long coherent 100ppb geochemical soil anomaly
- No broad scale drilling undertaken
- Limited exploration drilling has produced compelling results
- Historical Open Pit mines include Lady Gladys, Mulline Rose and numerous surface laterite pits



- Prospective for numerous open targets
- Well defined but poorly tested mineralised trend
- Significant intersections require follow up
- Some wide space drilling on 400m line spcaing
- Historical Open Pit mining includes Iguana and Lizard
- No broad scale exploration undertaken

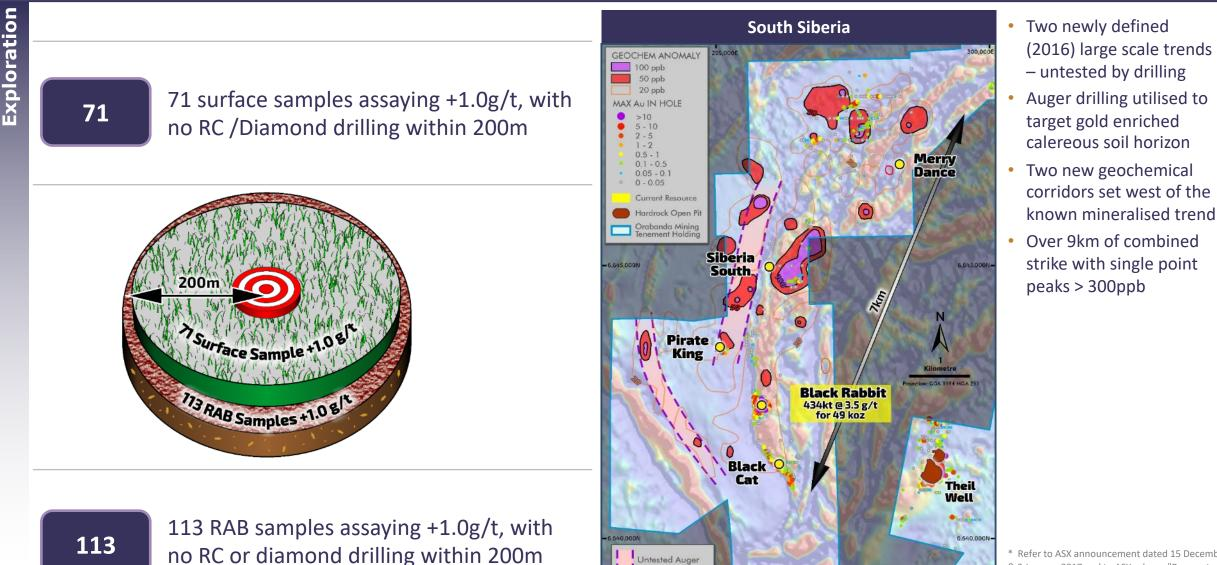
* For further drilling details refer to OBM website; Project Overview www.orabandamining.com.au

* Refer ASX announcements dated 15 December 2016, 3 January 2017 and 'Prospectus' dated 30/4/2019 for classified Mineral Resources reported in accordance with the JORC Code

** Refer ASX announcement dated 20 February 2017. For further drilling details refer the 'Project Overview' page of the OBM website (www.orabandamining.com.au)

LIMITED FOLLOW-UP TO PRIOR RESULTS





2016 Gold Anomalies * Refer to ASX announcement dated 15 December 2016 & 3 January 2017 and to ASX release "Prospectus" dated 30/4/2019, for classified Mineral Resources reported in accordance with the JORC Code. Note: The above table contains rounding adjustments

300,000



INVESTMENT HIGHLIGHTS

STRONG NEWSFLOW & MULTIPLE CATALYSTS





Coincident mine planning and development activities, including capital optimisation study, the DFS and ultimately the re-start of gold production





APPENDIX: ADDITIONAL SLIDES

HISTORICAL EXPLORATION RESULTS



Date	Announcement
28-Jun-18	Strong Underground Drilling Results From Golden Eagle – Central Shoot
14-Jun-18	Regional Exploration Update
31-May-18	Siberia Drilling defines Laterite Extension & Viable Low Grade Stockpile
29-May-18	Strong Underground Drilling Results From Golden Eagle – Central Shoot
24-Apr-18	Strong Progress Continues At Golden Eagle Underground Mine
17-Apr-18	Riverina Drilling Update
9-Aug-17	Replacement Davyhurst Exploration and Operations Update
8-Aug-17	Davyhurst Exploration and Operations Update
14-Jul-17	Davyhurst Mill Processing Commenced
22-Feb-17	Impressive Results From Initial Drilling At Waihi Complex
20-Feb-17	Significant Intercepts Across Multiple Mining Centres – Callion, Mulline & Riverina
14-Feb-17	Maiden Sand King Open Pit Reserve
9-Feb-17	Great Ophir Drilling – Confirms Down Plunge Mineralisation
25-Jan-17	Riverina Drilling Update
12-Jan-17	Riverina Drilling Confirms Significant Mineralisation
10-Jan-17	Callion Drilling Delivers Strong Results
3-Jan-17	Sand King Deposit Mineral Resource Update

Date	Announcement
15-Dec-16	Sand King Grades Strengthen Siberia Mining Operations
15-Dec-16	Missouri Deposit Mineral Resource and Reserve Update
6-Dec-16	Strong Final Missouri Drilling Results Recorded
24-Nov-16	Callion Drilling Returns 6.7M @ 11.03 g/t Au
23-Nov-16	Outstanding Siberia Drilling Results Continue
15-Nov-16	High Grade Results Continue at Siberia
2-Nov-16	High Grade Results Continue at Siberia
25-Oct-16	Siberia Drilling Update
22-Sep-16	Significant Drill Results from Siberia
13-Sep-16	Strong Initial Results from Siberia Diamond Drilling
29-Jul-16	Mt Ida – Encouraging Drilling Results at Bombay Prospect
28-Jul-16	Initial Diamond Drilling Intersects Significant Mineralisation at Callion
18-Jul-16	Drill Results Demonstrate Significant Potential at Walhalla North
15-Jun-16	Initial Drill Results Define Potential at Walhalla North Prospect
26-May-16	Initial Drill Results Define Potential at Dexy Prospect
19-May-16	Drill results from Golden Eagle delivers near term mining target
5-May-16	Initial Drilling Results from Davyhurst Highlight Exploration Potential
13-Feb-13	Swan Gold Prospectus

MINERAL RESOURCES & ORE RESERVES



MINERAL RESOURCES	MEASURED		INDICATED		INFERRED		TOTAL MATERIAL		RIAL	ORE RESERVES	PRC	VEN	PROB	ABLE	TOTAL MATERIAL		AL
	('000t)	(g/t Au)	('000t)	(g/t Au)	('000t)	(g/t Au)	('000t)	(g/t Au)	('000oz.)		('000t)	(g/t Au)	('000t)	(g/t Au)	('000t)	(g/t Au)	('000oz.)
GOLDEN EAGLE	-	-	345	2.5	311	2.6	656	2.5	54	MISSOURI	-	-	1,205	2.2	1,205	2.2	85
LIGHTS OF ISRAEL UNDERGROUND	-	-	74	4.3	180	4.2	254	4.2	35	SAND KING		-	820	2.5	820	2.5	65
MAKAI SHOOT	-	-	1,985	2.0	153	1.7	2,138	2.0	136	COMBINED TOTAL		_	2,025	2.3	2,025	2.3	150
WAIHI	-	-	805	2.4	109	2.4	914	2.4	71	COMBINED TOTAL	-	-	2,025	2.3	2,025	2.5	120
Central Davyhurst Subtotal	-	-	3,200	2.2	800	2.6	3,962	2.3	296								
LADY GLADYS	-	-	1,858	1.9	190	2.4	2,048	1.9	128								
RIVERINA AREA	-	-	941	2.4	1,644	2.5	2,585	2.5	205								
FOREHAND	-	-	386	1.7	436	1.9	822	1.8	48								
SILVER TONGUE	-	-	155	2.7	19	1.3	174	2.5	14								
SUNRAYSIA	-	-	175	2.1	318	2.0	493	2.0	32								
Riverina-Mulline Subtotal	-	-	3,515	2.1	2,607	2.3	6,122	2.2	427								
SAND KING	-	-	1,773	3.3	680	3.7	2,453	3.4	271								
MISSOURI	-	-	2,022	3.0	409	2.6	2,431	2.9	227								
PALMERSTON / CAMPERDOWN	-	-	118	2.3	174	2.4	292	2.4	22								
BEWICK MOREING	-	-	-	-	50	2.3	50	2.3	4								
BLACK RABBIT	-	-	-	-	434	3.5	434	3.5	49								
THIEL WELL	-	-	-	-	18	6.0	18	6.0	3								
iberia Subtotal	-	-	3,913	3.1	1,765	3.2	5,678	3.1	576								
CALLION	-	-	86	2.8	83	2.3	169	2.6	14								
Callion Subtotal	-	-	86	2.8	83	2.3	169	2.6	14								
FEDERAL FLAG	32	2.0	112	1.8	238	2.5	382	2.3	28								
SALMON GUMS	-	-	199	2.8	108	2.9	307	2.8	28								
WALHALLA	-	-	448 94	1.8	216	1.4	664	1.7	36 9								
WALHALLA NORTH	-	-	94 109	2.4 2.3	13	3.0 1.4	107	2.5 1.8	9 14								
MT BANJO MACEDON	-	-	-	-	126 186	1.4	235 186	1.8									
Valhalla Subtotal	32	2.0	962	2.1	887	2.0	1.881	2.1	11 126	1. All Resources listed with the				-		•	
IGUANA	- 32	2.0	962 690	2.1	2,032	2.0	2,722	2.1	126	under the JORC Code 2004 (re							
LIZARD	106	4.0	75	3.7	13	2.8	194	3.8	24	comply with JORC Code 2012	on the basis	that the info	rmation ha	s not mater	ially change	d since it wa	is last
ady Ida Subtotal	106	4.0	765	2.3	2.045	2.0	2,916	2.1	24	reported.							
Davyhurst Total	138	3.5	12.441	2.5	8.187	2.4	20.728	2.5	1,640	2. The Missouri and Sand King N							
	130	5.5	12,771	2.5	0,107	2.7	20,720	2.5	1,040	Code 2012, and initially relea	sed to the m	arket on 15	December 2	2016 (Misso	uri) 3 Janua	ry 2017 (Sai	nd King).
BALDOCK	-	-	136	18.6	0	0.0	136	18.6	81	3. The First Hit and Lady Bountil	ful Resources	s are no long	er held by tl	he Company	and as sucl	h have been	omitted
METEOR	-	-	-	-	143	9.3	143	9.3	43	the above table.		0					
WHINNEN	-	-	-	-	39	13.3	39	13.3	17								
Aount Ida Total	-	-	136	18.6	182	10.2	318	13.8	141	4. The adjacent table contains r	ounding adju	istments.					
								2.6	1,780								

ORABANDA MINING

David Quinlivan

Managing Director Email: <u>david.quinlivan@orabandamining.com.au</u> Phone: +61 8 6365 4548